

Midpeninsula Regional Open Space District

OPEN SPACE

OPEN SPACE MAINTENACE AND RESTORATION PROGRAM

San Mateo County Planning Commission December 13, 2023

Midpen's Mission(s)



Midpen's mission: to acquire and preserve a regional greenbelt of open space land in perpetuity, protect and restore the natural environment, and provide opportunities for ecologically sensitive public enjoyment and education.

On the Coast, Midpen has an expanded mission to acquire and preserve agricultural land of regional significance, preserve rural character and encourage viable agricultural uses of land resources.



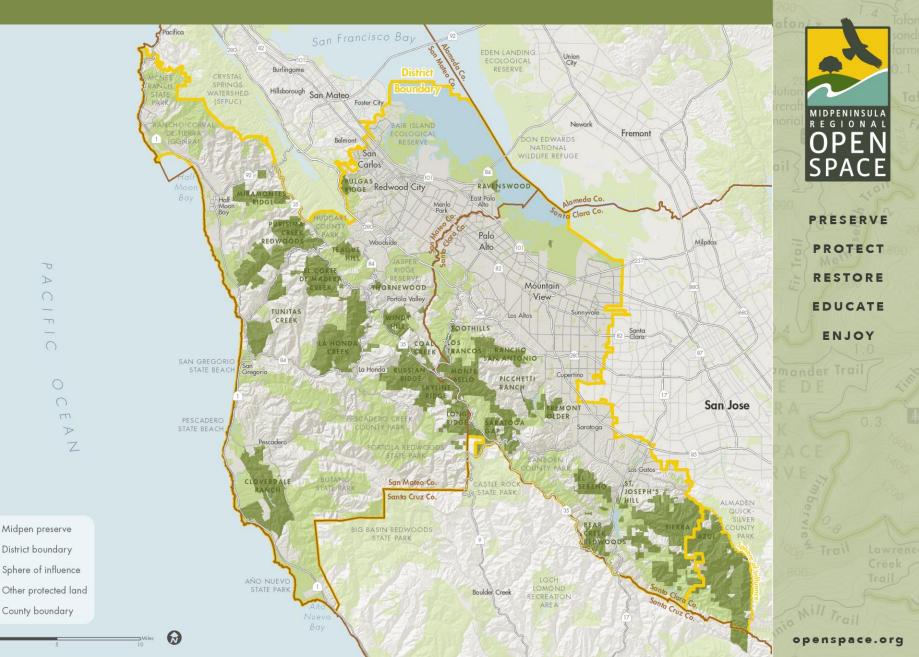
SPACE PRESERVE PROTECT RESTORE EDUCATE

OPEN

ENJOY

openspace.org

Midpen's Lands



Some Midpen Facts

- Public agency, created in 1972 by a grassroots voter initiative
- 763,000 constituents (2020)
- Elected board: seven directors
- Funded primarily through property tax
- 27 Preserves in Santa Clara, San Mateo and Santa Cruz counties
- Preserved over 70,000 acres, 250+ miles of trails
- Preserves are free and open to the public
- Main office in Los Altos + field offices
- 200 employees, ~1,000 volunteers
- \$300 million voter-approved general obligation bond passed in 2014 to support public priorities









PRESERVE PROTECT RESTORE EDUCATE ENJOY



Midpeninsula Regional Open Space District


Covered Activities





Covered Activities - Categories

- Routine Maintenance Activities
- Small-scale Facility Improvements and New Low-intensity/Small Footprint Facilities
- Restoration and Enhancement Activities





Routine Maintenance



Stream Crossing Culverts



Culvert Repair/ Replacement	150 LF creek, 3,000 SF
	100 CY culvert replacement
Limits Per Site	10 CY culvert repair
	20,000 SF, 5,000 CY
Annual Limits	8-25 culverts sites/year





Culvert Maintenance



Plugged Culvert



Cleared Culvert



Trail Maintenance and Grading



www.openspace.org



Trail and Road Brushing



Integrated Pest Management Program Vegetation Brushing Roads and Trails Tre trai

Estimated 230 miles of road and trail annually

Treatment: 10' off road edge, 3' off trail

Annual Limits

724 acres



Wildland Fire Program (District-wide Totals)

Activity				
	Treatment Type	Unit	Create New or Maintain Existing	Maximum Annual Treatments (Acres)
Shaded Fuelbreaks	Manual, mechanical,	Acre	New	50
	herbicide, prescribed herbivory		Maintain	100
Non-Shaded Fuelbreaks	Mechanical,	Acre	New	5
	herbicide, prescribed herbivory		Maintain	80
A	I,230a	ocros	New	
Annual Limits	1,200	acres	1 10 11	

Activity	Treatment Type	Unit	Create New or Maintain Existing	Maximum Annual Treatments (Acres)
Evacuation Routes, Critical	Manual, mechanical,	Acre	New	400
Infrastructure, Fire Management herbicide, Logistics Fuelbreaks prescribed herbivor			Maintain	400
Target Hazards Fuelbreaks	Manual, mechanical, herbicide, prescribed herbivory	Acre	New	20
			Maintain	20
Fire Agency New Recommended	Manual, mechanical, herbicide, prescribed herbivory	Acre	New	100
Fuelbreaks			Maintain	N/Aª
Ingress/Egress Route Fuelbreaks	Mechanical, herbicide, prescribed herbivory	Acre	New	25
			Maintain	25
Disclines	Mechanical, herbicide	Acre	New	10
			Maintain	60
Midpen Structures and FacilitiesManual, mechanical,Defensible Spaceherbicide		Acre	New	As needed
			Maintain	175
Fire Management Logistics Areas Manual, mechani		Acre	New	100
			Maintain	30
Eucalyptus and Acacia Removal Ma	Manual, mechanical,	Acre	New	20 ^b
	herbicide		Maintain	10
Fuel Reduction Areas	Manual, mechanical,	Acre	New	500
herbicide, prescribed herbivory			Maintain	500
Total			New	1,230
			Maintain	1,400


Notes: Monitoring actions will be determined by Midpen employees annually. Prescribed burning units and maximum burns per year will be defined through development of the PFP.

^a Fire agency recommended fuelbreaks are maintained under the applicable category.

^b An average of 55 trees and a maximum of 105 trees over 8 inches DBH per acre could be removed.



Wildland Fire Program Sites Before & After Maintenance



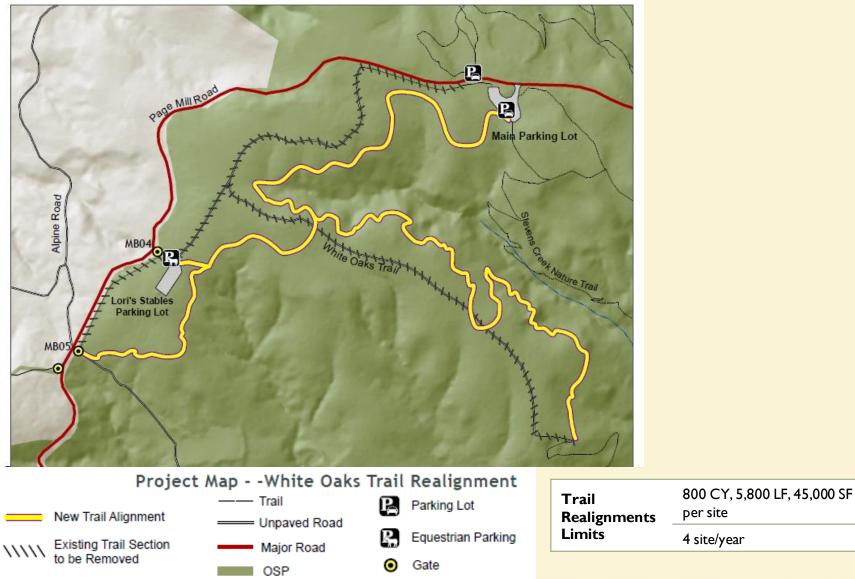
www.openspace.org



Small-scale Facility Improvements and New Low-intensity/Small Footprint Facilities



Trail Realignment – Monte Bello OSP





Grazing Water Systems





Restoration and Enhancement



Restoration Limits

Ponds Restoration	20,000 SF, 1,200 CY per site, max 2 per year
Road Removal	160,000 SF, 10,000 LF, 10,000 CY per site, max 4 sites per year
Ecosystem Resiliency Fuel Treatments*	500 acres max, up to 20 sites and up to 50-150 trees removed per year across all sites
Non-native vegetation removal	450 acres, up to 30 trees, max 122 sites
	Max 148 sites/year that intersect jurisdictional areas





Midpeninsula Regional Open Space District

OPEN SPACE

Covered Activities Development Process





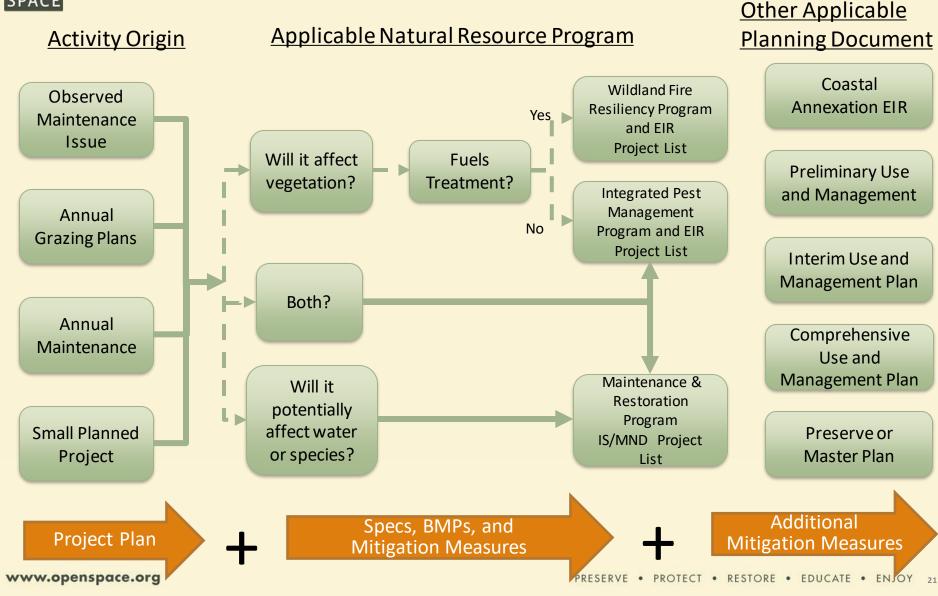
Midpen's Workflow for Covered Activities

- Generate Annual Project List
- Analyze Applicable Natural Resource Programs
- Review Applicable Planning CEQA documents
- Make Final State and Federal Environmental Permit Determination
- Project ready for County Permits
- Provide annual report to all applicable regulatory agencies at conclusion of implementation season



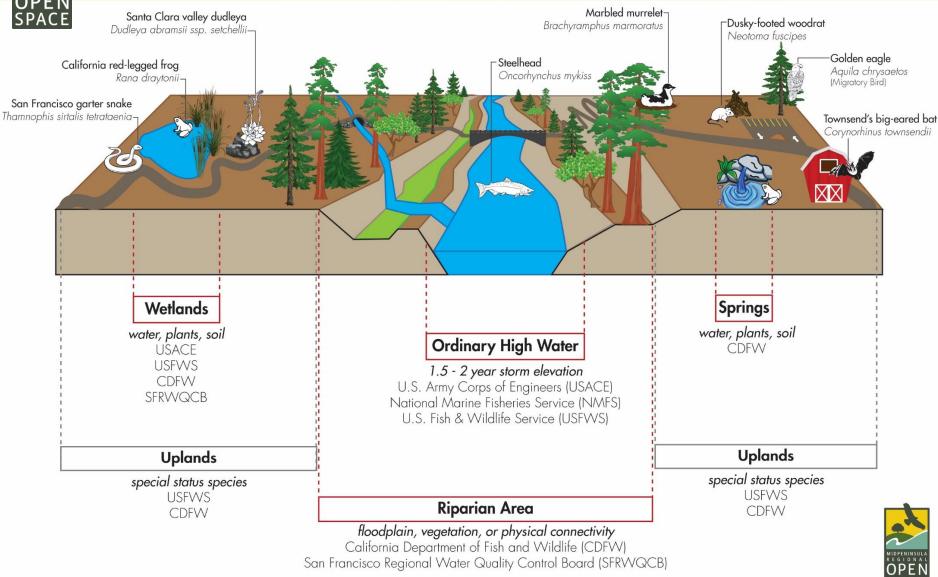


Midpen's Covered Activities Development Process





Environmental Jurisdiction Diagram



*Does not include:

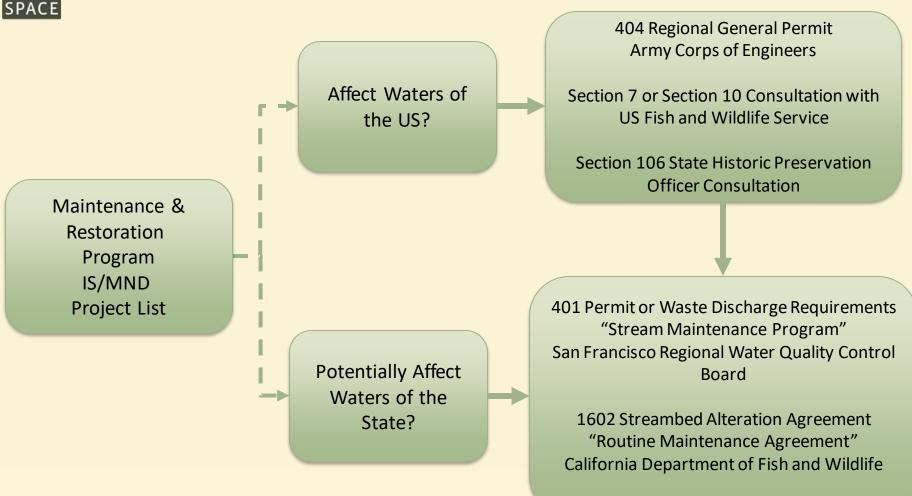
- Water Rights administered by the State Water Resources Control Board

- City or County Environmental Ordinances or Codes

www.openspace.org Created by: Jamie Hawk, Aaron Hebert & Julie Andersen, MROSD Staff



Midpen's Covered Activities Development Process



Section 10 Recovery permit USFWS



Questions?